

#### FIELD REPORT

Stone Harbor Maintenance Dredging

DATE March 10, 2016

TO Jill Gougher

COPY MADN

FROM BEWI

FROM BEWI A06772

ADDRESS COWI Marine North America 20 East Clementon Rd.

Suite 201N

Gibbsboro, NJ 08026

TEL 856-248-1200 FAX 856-248-1206 WWW cowi-na.com

**PAGE** 1/8

# **Project Information**

Owner: The Contractor: Sevenson Environmental Services, Inc.

Borough of Stone Harbor

## **Daily Site Visit Information**

Purpose of Visit: Observation of work in progress

Contractor: Sevenson Environmental Services, Inc. Superintendent: Douglas Pike

#### **Arrival**

Time (HHMM): 0600 Weather: □ Sunny ■ Clear □ Overcast □ Rain □ Snow

Air Temp (°F): 56 Wind: ■ Light □ Moderate □ High Humidity: ■ Dry □ Moderate □ Humid

Departure

Time (HHMM): 1430 Weather: ■ Sunny □ Clear □ Overcast □ Rain □ Snow

Air Temp (°F): 70 Wind: ■ Light □ Moderate □ High Humidity: ■ Dry □ Moderate □ Humid

## **Site Locations:**

Field Office: Construction Personnel On Site: 2-3

Equipment on Site (Standby or Operating): Operational - Office Trailers (x2)

Observations: Sevensons personnel working in trailers.

North Basin: Construction Personnel On Site: 2-3

Equipment on Site (Standby or Operating): Operational – Excavator, Boat (x1)

Observations: Mechanical dredging operations in progress.

**De-watering** Construction Personnel On Site: 6-7

Area: Equipment on Site (Standby or Operating): Operational – Sump Pump (x4), Filtration System,

Front End Loader, Excavator (x4), Skid-steer, Geobags (x8), Standby - De-sanding Plant,

Cement Silo


Observations: Sand blending, material disposal, and cleanup in progress. Mechanical

dredging in North Basin in progress.

Actions to be Taken: Cleanup.

Enclosures: Photographs

Photographs



Photograph 1: De-Watering Area – Cleanup of dredge slurry. (Looking south)




Photograph 2: North Basin – Mechanical dredging in progress. (Looking south)



Photograph 3: Shelter Haven – Hydraulic dredge on standby. (Looking southeast)



Photograph 4: De-Watering Area – Dredged material from geobag failure. (Looking west)



Photograph 5: De-watering Area/North Basin - Dredged material, discharge pipes. (Looking west)



Photograph 6: De-Watering Area – Dredged material, filtration system. (Looking north)




Photograph 7: De-Watering Area – Sand blending in progress. (Looking south)




Photograph 8: De-Watering Area – Elevated parking area, equipment on standby. (Looking northeast)



Photograph 9: Site Entrance. (Looking east)



Photograph 10: De-watering Area – Sand blending in progress. (Looking south)



Photograph 11: De-Watering Area – Material disposal in progress. (Looking west)



Photograph 12: De-Watering Area – Sand blending in progress. (Looking north)